


Before: Wide Streets. Narrow sidewalks. No landscaping.




Before: No street interaction with parking garages.



Before: Wide Streets. Narrow sidewalks. No landscaping.



Under Construction: Streets removed and rebuilt





Under Construction: Streets removed and rebuilt






New Streets: Narrower car lanes. Wider, landscaped sidewalks.







New Streets: Enhanced pedestrian crossings




New Streets: Connectivity with urban parks




New Streets: Narrower car lanes. Wider, landscaped sidewalks.




New Streets: Parking garage with street interaction. Landscaped sidewalks.





BRICKTOWN CANAL

Before: California Street




BRICKTOWN CANAL

Today: Same "Street"



BRICKTOWN CANAL

Today: Same "Street"



MAPS 3: OKLAHOMA RIVER

Before: Occasionally had to mow



OKLAHOMA RIVER

Today: U.S. Olympic Training Site




OKLAHOMA RIVER


Today: Oklahoma City Boathouse District



Opened Riversport Rapids for US Olympics Road to Rio on May 7



Opened Riversport Rapids for US Olympics Road to Rio on May 7




Hosted US Olympics "Road to Rio" Whitewater Kayak Competition



Hosted US Olympics "Road to Rio" Whitewater Kayak Competition



Handing out medals at US Olympics "Road to Rio" Whitewater Kayak Competition



Under Construction: MAPS 3 Senior Wellness Centers




In Design: MAPS 3 Convention Center
















In Design: Modern Streetcar System



Hundreds of miles of bike trails



Adding sidewalks throughout the city



More to come:

Sidewalks

Hike and Bike Trails

Senior Wellness Centers

New Convention Center

Fairgrounds Improvements

