Welcome to the 2023 FRPA Conference!



August 28 - 31, 2023 | Orlando, FL



How Florida Became a State of Parks



FORCES listory of Florida Land Conservatio

Clay Henderson

www.clayhendersonauthor.com

LEARNING OBJECTIVES

- 1. Florida has created over 11 million acres of parks and preserves over the last century.
- 2. Florida has the best state park system in the nation.
- 3. Over 500 local parks have been established in the last 30 years.



Over the last century, Florida assembled eleven million acres of national/state/local parks and preserves, more than any other state.

The nation's first wildlife refuge was established in Florida.

Everglades Nation Park is a World Heritage Site

Florida State Parks are considered among the best in the nation.

Over 600 local parks have been created in recent years under the Florida Communities Trust program.


in 2023, the Florida Legislature appropriated over \$1 billion for land conservation.





Florida is like no other place on earth! 1300 miles of coastline 7800 Lakes 27 First Magnitude Springs The Everglades Florida Keys


Florida's natural beauty inspired the birth of the modern environmental movement



William Bartram 1774 Florida exploration inspired Thoreau, Emerson, Humboldt, Coleridge, Wordsworth



John James Audubon Florida tour in 1832 inspired wildlife conservation and establishment of the Audubon Society




John Muir


John Muir 1866 trek through Florida marked the beginnings of ecology. His work Inspired creation of the National Park System

Places visited by Bartram, Audubon, and Muir are now National and State Parks, Forests, and Refuges

Timucuan Ecological and Historic National Preserve Castillo de San Marcos National Monument Washington Oaks State Park Bulow Creek State Park Tomoka State Park Lake Woodruff National Wildlife Refuge DeLeon Springs State Park Everglades National Park Canaveral National Seashore Indian Key Historic State Park


Key West National Wildlife Refuge Dry Tortugas National Park. Haw Creek Preserve State Park Amelia Island Bahia Honda State Park Blue Springs State Park Cedar Key National Wildlife Refuge Hontoon Island State Park Paynes Prairie State Preserve Key West National Wildlife Refuge Ocala National Forest



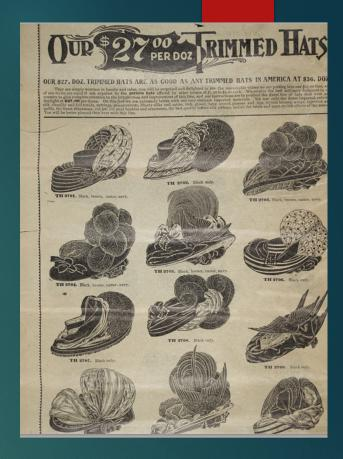


Feather Wars 1890s


90% of Florida's wading Birds were killed



Guy Bradley, Audubon warden Monroe County Deputy Murdered 1905.



1901 Audubon Model Law passed in Florida. Banned possession of a dead Non-game bird.





Theodore Roosevelt Came to Tampa Bay as part of the Cuban Expeditionary Force in 1898

[COPY]


WHITE HOUSE

March 14th, 1903.

It is hereby ordered that Pelican Island in Indian River in section nine, township thirty-one south, range thirtynine east, State of Florida, be, and it is hereby, reserved and set apart for the use of the Department of Agriculture as a preserve and breeding ground for native birds.

Theodore Roosevelt.

Theodore Roosevelt Pelican Island 1903 America's first national wildlife refuge



Theodore Roosevelt And John Muir

Pelican Island Passage Key Indian Key Key West Islands Dry Tortugas Pine Island Matlacha Pass Palma Sola Island Bay **Ocala National Forest Choctawhatchee National Forest** Ponce de Leon Inlet

Theodore Roosevelt Conservation Legacy

Ten Executive Orders Conserved one million Acres of Florida




Royal Park Hammock State Park Florida's first state park 1915




Florida Federation of Women's Clubs



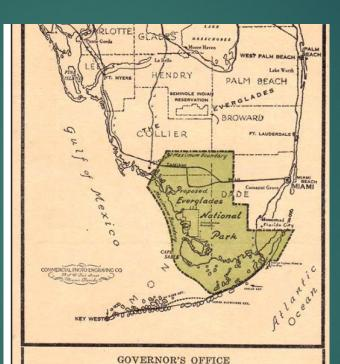


May Mann Jennings

Saving the Everglades




President-elect Franklin Roosevelt Tours Florida Bay prior to inauguration



ALBANY, N. Y. September 25, 1930 Dear Mr. Coe: "I am glad that the Everglades National Park project is getting on so well. I can tell you that, knowing this country at first hand, I am very hopeful that it can be preserved for the nation for all time." Very sincerely yours, FRANKLIN D. ROOSEVELT Issued by The Everglades National

Park Association, Miami, Fla. and Washington, D. C.



Ernest Coe "Father of the Everglades"

FDR pushed to establish Everglades National Park Congress authorized in 1934 Contingent upon state purchase of lands



Marjorie Stoneman Douglas







Decides National Park December 6, 1947



President Truman and John Pennekamp, first Chair of State Parks Commission



Senator Spessard Holland



Birth of the State Park System


- Highland Hammock
- Gold Head Branch State Park
- Myakka River State Park
- Hillsborough River State Park
- O'Leno State Park
- Fort Clinch State Park Keystone
- Tomoka State Park
- Torreya State Park
- Florida Caverns State Park
- Ravine Gardens State Park




FDR and the CCC

Emergency Conservation Works Act 1933 Civilian Conservation Corps

50,000 "CCC boys" put to work in Florida To build state parks and state forests.



Highland Hammock State Park Florida's First State Park Donated by Roebling Family Built by the CCC



John Roebling

National Forests of Florida Ocala National Forest T. Roosevelt 1908 Osceola National Forest Herbert Hoover 1931 Apalachicola National Forest FDR 1938

1.2 million acres1400 miles of trails85,000 acres of wilderness.





Fern Hammock Springs



Choctawhatchee National Forest

Outdoor Conservation Act of 1963



Sponsored by Freshman legislator Lawton Chiles Created Land Acquisition Trust Fund Funded by the "bikini tax" Later by severance tax on phosphate





Ney Landrum: Staff Director Committee on Recreation and Development State Parks Director 1971-1989 State Parks created With funds from the 1963 \$20 million Bond Issue



Wekiva 1969



Bill Baggs1966



St. George Island 1963



Sebastian Inlet 1969



Blue Spring










Florida Keys John Pennekamp Coral Reef State Park Bahia Honda State Park Long Key State Park Indian Key State Preserve





tten Mermaids - The Undersea World of Jacques Cousteau

THE FORGOTTEN MERMAIDS

Jacques Cousteau Blue Springs 1972 Led to establishment of state park




MAMMOTH JETPORT TO WHISK COMMUNITY INTO THE FUTURE

dance beland received a trees ofth the start of construction of a mammoth jetport, he biggest ever anywhere, just 48 miles away



Marjory Stoneman Douglas


Everglades Jetport 1970







Joe Browder



Nathaniel Reed





Big Cypress National Preserve

NPS photo



Sir Lancelot Jones





Biscayne National Park

Lloyd Miller "Father of Biscayne National Park"

NPS photo

National Wildlife Refuges in Florida

1903 Pelican Island

- 1905 Passage Key
- 1908 Island Bay
- 1908 Matlacha Pass
- 1908 Key West
- 1908 Pine Island
- 1920 Caloosahatchee
- 1930 St. Marks
- 1938 Great White Heron
- 1945 Sanibel now Ding Darling
- 1951 Loxahatchee
- 1951 Pinellas
- 1957 National Key Deer Refuge
- 1963 Merritt Island
- 1964 Lake Woodruff
- 1968 St. Vincent
- 1969 Hobe Sound now Nat Reed
- 1971 St Johns
- 1974 Egmont Key

1070	т п
1979	Lower Suwannee
1980	Crocodile Lakes
1983	Crystal River
1989	Florida Panther
1991	Archie Carr NW
1993	Lake Wales Ridge
1996	Ten Thousand Islands
2012	Everglades Headwaters






Sanibel NWR established by President Harry Truman and expanded through Duck Stamp program established by Ding Darling. The refuge is among the most Visited refuge in the country.



Merritt Island NWR established through agreement With NASA and includes 63,000 acres of Kennedy Space Center. Allen Cruickshank led the effort to Establish the refuge.





National Seashores







Artist Doris Leeper was the driving force Behind establishment of Canaveral National Seashore

NPS photo



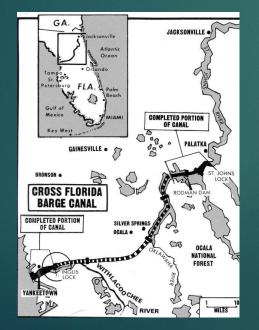
J. Earle Bowden editorial cartoons For Pensacola News-Journal push Public opinion for establishment Of Gulf Islands National Seashore.







Cross Florida Barge Canal









From Boondoggle to Greenway

Marjorie Carr



Marjorie Harris Carr Cross Florida Greenway 70,000 acres 110 miles long St. Johns River to Gulf



Environmentally Endangered Lands



ELMS1

Land and Water Conservation Act 1972 Land Conservation Act 1972 Linkage between land conservation and growth management \$200 million for purchase of "Environmentally Endangered Lands" \$40 million for state parks




Gov. Reubin Askew






Rookery Bay and Fakahatchee Strand were early priorities



Governor Bob Graham

Save Our Everglades Save Our Coasts Save Our Rivers

Conservation and Recreational Lands



Graham and Marjory Stoneman Douglas

Save Our Everglades



Photo: Audubon of Florida

Beginning the Kissimmee River Restoration was the important task of Save Our Everglades

Save Our Rivers



Suwannee River Brown Tract

Northwest Florida WMD Wakulla Springs 2 888 acres Escambia River floodplain 17 998 acres Choctawhatchee River floodplain 35.198 acres Apalach1cola River floodplain 35.509 acres

Suwanee River WMD Suwanee River Buffer Lands 150,000 acres

St. Johns River WMD St. Johns Headwaters: 165,000 acres

South Florida WMD Green Swamp 125,000acres

SFWMD Water Conservation Areas 217.429 acres

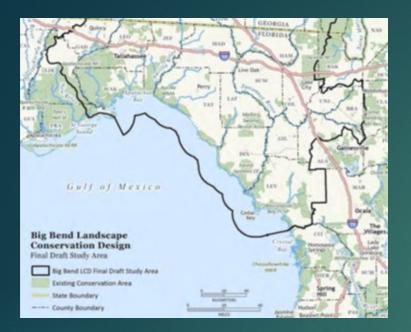
Save Our Coasts



Coastal State Parks

Henderson Beach Amelia Island Lover's Key Grayton Beach Don Pedro Island Avalon

73 miles of coastline preserved 73,000 acres



Big Bend 1986 Purchase by TNC from Buckeye Cellulose 60 miles of coastline 75,000 acres Largest conservation purchase at the time TNC became largest landowner on Gulf Coast



George Willson TNC



Photo: CCA

CARL

Conservation and Recreation Lands 1979 Division of State Lands Land Acquisition and Management Advisory Council "to conserve and protect environmentally unique and irreplaceable lands that contain native, relatively unaltered flora and fauna representing a natural area unique to or scarce within a regional of Florida."

North Key Largo Hammocks



Wekiva





Governor Bob Martinez Preservation 2000 1990

"I believe Preservation 2000 will do more to protect our environment, to protect Florida we all know and love, than anything else we can do"



1.8 million acres preserved!17 new state parks13 new state forests

Preservation 2000 10 year \$3 billion program

\$300 million per year

\$150 million CARL
\$90 million Save Our Rivers
\$30 million Florida Communities Trust
\$26 million forests, parks, wildlife mgt
\$3.9 million Rails to Trails

P2000-17 new state parks

Fanning Spring Troy Spring Deer Lake Curry Hammock Seabranch Catfish Creek Letchworth Mounds Kissimmee Prairie Alafia River Kissimmee Prairie Bald Point Camp Helen Charlotte Harbor Cockroach Bsy Lake June in Winter Tarkiln Bayou Topsail Hill





Fran Mainella Florida Parks Service Director 1989-2001 National Park Service Director 2001-2005





14 State Forests

Carl Duval Moore State Forest Etoniah Creek State Forest Goethe State Forest Jennings State Forest Lake George State Forest Lake Talquin State Forest Big Econ State Forest) Myakka State Forest Okaloacoochee State Forest Picayune Strand State Forest Point Washington State Forest **Ross Prairie State Forest** Tate's Hell State Forest Wakulla State Forest



Cedar Point Jacksonville



Split Oak Orange County



Deering Estate Addition Dade County



FLORIDA COMMUNITIES TRUST

Florida Communities Trust 628 Grants 523 local parks

Princess Place Flagler County





Tallahassee-St. Marks Trail Pinellas Trail Withlacoochee State Trail Jacksonville-Baldwin Trail Timpoochee Trail Gen. James A. Fleet State Trail West Orange Trail Gainesville-Hawthorne State Trail Legacy Trail East Central Florida Rail Trail

Florida National Scenic Trail

30 YEARS OF TRAILBLAZING IN FLORIDA



BIRTH OF THE FLORIDA TRAIL

On October 29, 1966, Jim Kern, founder of the Fic Association, and like-minded hiking enthusiasts began b Florida Trail at the entrance to Clearwater Lake Recrea in the Octala National Forest. The first 26-mile section, Road 40. In 1983, the Florida Trail earned Congressional reand was designated the Florida National Scenic Trail under the Trails System Act of 1968. The Florida Trail is one or National Scenic Trails and one of three contained within a state. As of the 50th anniversary of the trail in 2016, mor 1000 miles of continuous trail have been completed throug efforts of many volunteers. The trail spans the length of the from Big Cypress National Preserve in South Florida to Gut National Scenic the Panhandle, with a spur trail connecting it to a national trail network from from around the world discover the 'real Flor this footpath that passes through the state's v

NBORED BY THE FLORIDA TRAIL

F-883

Jim Kern





Conservation Amendment Passes 72% of vote 1998


Gov. Bush makes Florida Forever A priority in 1999

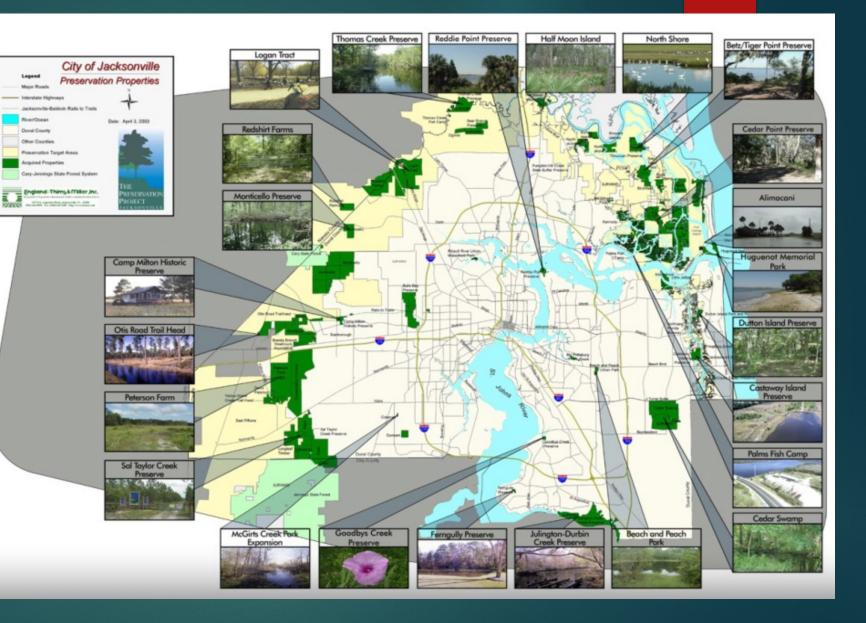
\$300 million per year for 10 years

\$105m for large scale projects
\$105m for WMDs
\$72m for Fla. Communities Trust
\$4.5 each to Parks, Forests, FWC
\$4.5m for Greenways/Trails




Mayor John Delaney






Jacksonville Preservation Project





Syd Kitson



Bobcock Ranch Preserve 67,000 acres 2006 special appropriation \$350 million

Local Bond Programs

Alachua Brevard Broward Charlotte Collier Flagler Hillsborough Jacksonville Indian River Lake Leon

Manatee Martin Miami-Dade Osceola Palm Beach Pasco Pinellas Polk Sarasota Seminole <u>St. Lucie</u> Volusia

23 counties in Florida have voter approved Conservation acquisitions programs that total over \$15 billion.

Volusia Sarasota Pinellas Alachua

Voters have approved bond measures three times

Volusia Forever


1986-2000-2020



1991-20082.8 million acresProtected

In 2008 the Great Recession brought Florida Forever to an abrupt end.

In 2011 Gov. Rick Scott was ready to close state parks And sell off conservation lands.





Protesters at Washington Oaks State Parks



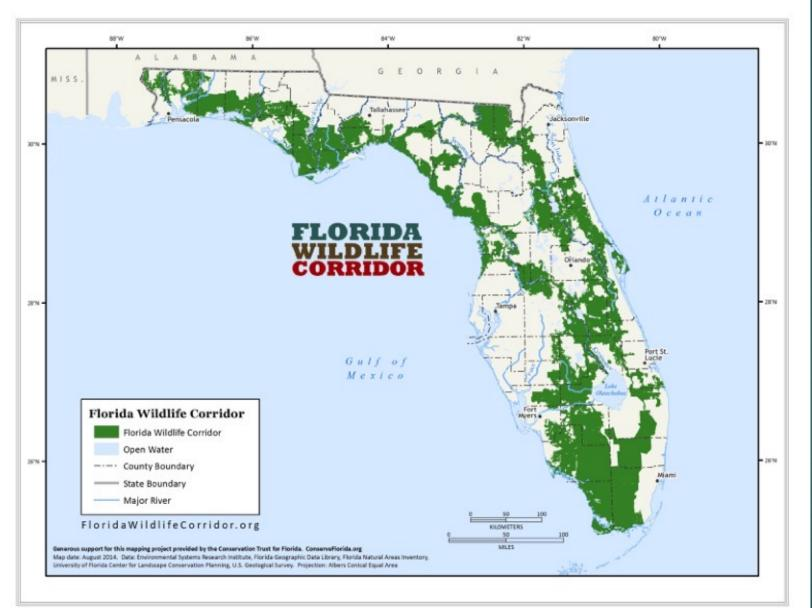
2014 Florida voters overwhelming approved the largest conservation finance program In our nation's history. \$23 billion for conservation.



Florida Legacy Act 2016 \$200 million for Everglades \$50 million for springs \$5 million for Lake Apopka

2023 Amendments \$100 million for Florida Forever From Amendment 1

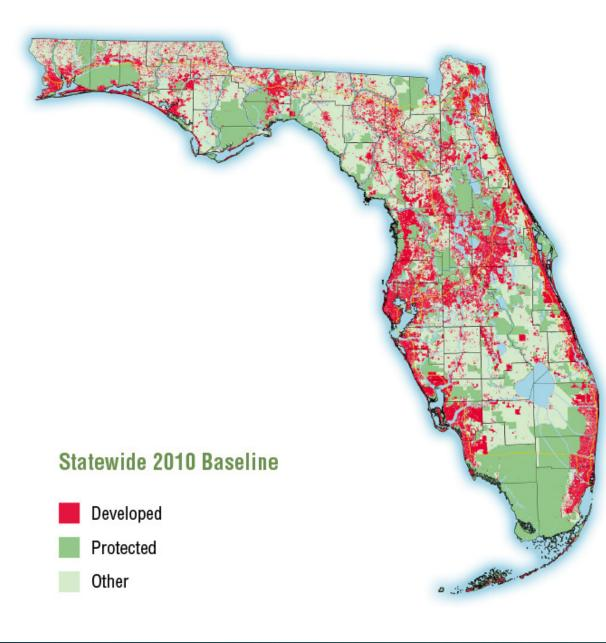




Florida Wildlife Corridor Act 17 million acres 11 million have been protected



Carlton Ward and the Florida Wildlife Corridor Expedition



Currently 10 million acres or 31% of Florida's land area is in Conservation.

Losing 100,000 acres per year





Florida Area: 34,721,280

TIIF Lands given away 19,000,000 55% of all Florida lands


Total Conservation lands 10,936,887 32% of all Florida lands

Ecological Greenways Map 19,520,692. acres 56% of all Florida lands

The Nature Conservancy Map 15,970,406 acres 45% of all Florida



Florida will need to Conserve at least 40% Of its land are to protect Its biodiversity.



Thank You!

ClayHenderson

www.clayhendersonauthor.com

Available through University Press of Florida



For more information about the Florida Recreation and Park Association visit frpa.org